

Available online at http://www.journalcra.com

International Journal of Current Research Vol. 8, Issue, 05, pp.30968-30971, May, 2016 INTERNATIONAL JOURNAL OF CURRENT RESEARCH

# **RESEARCH ARTICLE**

## MULTIPLE USE OF DESICCATED LIK RIVER OF THE THAR DESERT IN WESTERN RAJASTHAN

\*Jakhar, S. R.

Department of Geology, Jai Narain Vyas University, Jodhpur, Rajasthan, India

ARTICLE INFO	ABSTRACT
Article History: Received 04 <sup>th</sup> February, 2016 Received in revised form 23 <sup>rd</sup> March, 2016 Accepted 09 <sup>th</sup> April, 2016 Published online 10 <sup>th</sup> May, 2016	It is well established through studies of diverse parameters that there are a number of palaeochannels exist in the Thar Desert of western Rajasthan. These palaeochannels are good sites for plantation. Plants through their transpiration process increases in content of water vapour in the atmosphere leading to precipitation in form of rain. The rain will reduce frequency and intensity of draught and will convert dry land into greenery which will check further extension of the desert. Other then wood we will get a number of products from plants too. The primary aim of the present study is to find out the possible cause of the contribution of palaeochannels for well being of local residents of the area.
Key words:	
Desiccated Lik River, Palaeochannels, Plantation,	

**Copyright** © 2016, Jakhar. This is an open access article distributed under the Creative Commons Attribution License, which permits unrestricted use, distribution, and reproduction in any medium, provided the original work is properly cited.

Citation: Jakhar, S. R. 2016. "Multiple Use of Desiccated Lik River of the Thar Desert in Western Rajasthan", International Journal of Current Research, 8, (05), 30968-30971.

### **INTRODUCTION**

Drought, Desert, Western Rajasthan.

The Thar Desert exists mainly in western part of the state and occupies an area about 57% of the total area of the state. The region is arid and having low rainfall. The average annual rainfall varies between 150 and 400 mm. The maximum temperature goes up to  $50^{\circ}$ C (average  $40 - 45^{\circ}$ C) in summers and minimum air temperature range between 1- 2°C (average  $10 - 12^{\circ}$ C) in winters. It has been inferred that sometime in the past the desert was a green land recharged by a very mighty Himalayan river "Sarswati' flowing through western Rajasthan and meeting Arabian Sea. Sarswati is described as a mighty and holy river of India in the Vedic period literature like Rigveda, Yajurveda, Ramayana, and Mahabharata etc. (Kochhar, 1997). The river become extinct about 1500-2000 B.C. Numerous workers (Kar, 1988, 1999; Roy and Jakhar, 2002; Bhardwaj, 1987; Bhadra et al., 2009; Thussu, 1999; Valdiya, 2002; Kar, and Ghosh, 1984; Yashpal et al., 1980; Bakliwal, and Grover, 1988; Sahai, 1999; Gupta et al., 2004; 1999) have worked on palaeochannels of the Rajawat. Sarswati and its tributaries in western Rajasthan. They have been recognised by scientist of different disciplines on basis of data gathered by them including remote sensing imageries, geomorphic features, occurrence of fluvial deposits and ground checks. These palaeochannel are oriented in NE-SW to N-S direction.

\**Corresponding author: Jakhar, S. R.,* Department of Geology, Jai Narain Vyas University, Jodhpur, Rajasthan, India. However some of palaeochannels cum desiccated rivers were flowing almost parallel to NW-SE direction i.e. almost right angle to the path of present Arabian monsoon which is trending in NE-SW direction in Rajasthan. The palaeodrainage map prepared by Regional Remote Sensing Centre, Jodhpur is shown in figure 1. The Lik River (Fig. 2A and B) is desiccated one and lies in Jaisalmer and Barmer districts of Rajasthan. The orientation of the river is almost NNW-SSE (Jakhar, 2010)

#### Lik River and Plantation

To start within a palaeochannel for plantation, the Lik River may be chosen for experimental work. The Lik river is a western tributary of the ephemeral river Luni. The river originates from rhyolitic mounds (Roy and Jakhar, 2002) exposed west of village Bhaniyana (Fig. 2A and B). It traverses more than hundred kilometres distance to join the Luni River near Balotra in Barmer district (Fig. 2A and B). The river has not witnessed continuous water flow in the living memory. With lapse of time the meandering river lost its identity as its course is obstructed by the moving sand dunes. In its entire course it passes through hard and weathering resistant volcanic rock rhyolite. The river is more or less wider than halfkilometre throughout its course. The human habitation have encroached the sight of the old and abandoned channel of the river. It is a good site for plantation because state Government have already started laying pipeline to bring drinking water from Indira Gandhi Canal to Pokaran and then to Bhaniyana, Phalsund and Balotra area (Fig. 2A and B, Photo 1).

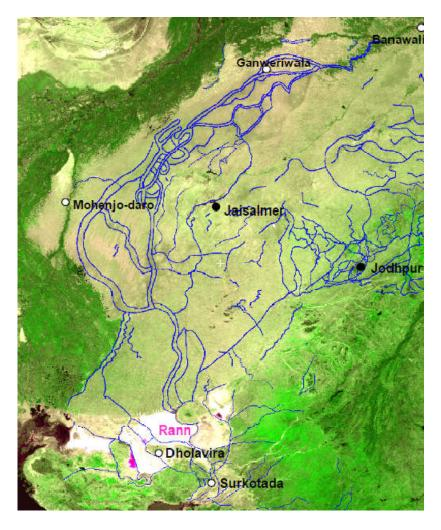


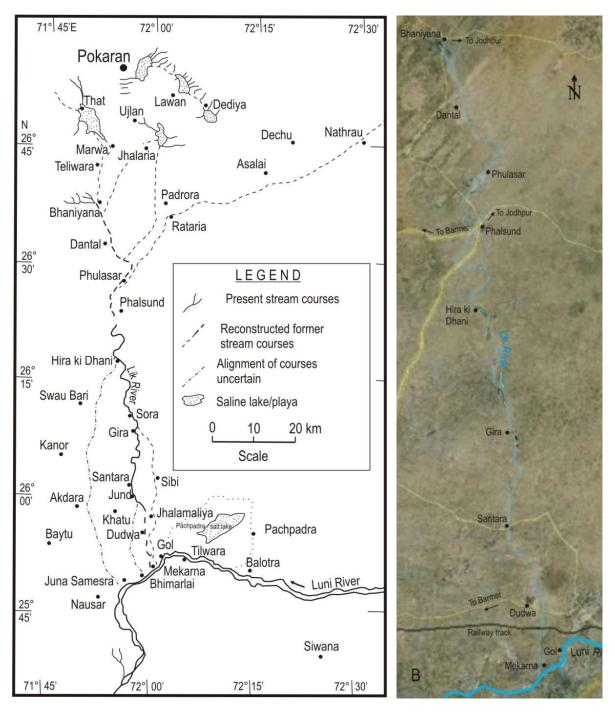
Figure 1. Palaeodrainage Network Map of The Indian Desert Region using IRS P3 WiFS Image (RRSC, Jodhpur, Rajasthan)

It is planned to lay pipeline almost parallel to the Lik River from the village Bhaniyana onwards. If water is released at village Bhaniyana in the river then it will flow upto Balotra via Phalsund without lifting it in between because of natural gradient of the river. However because of settlement, sand dunes and shortage of water it may not be possible to release the water in the river for free flow but at different places water may be released from the pipeline through taped pipes in the river course at intervals of one or half kilometers distance and after every 15 to 20 days interval to grow forest plantation in the river.

The orientation of the course of the Lik river is parallel to NNW-SSE direction i.e. almost right angle to the path of present Arabian monsoon which is trending in NE-SW direction. Long height trees may be selected for plantation in the river to make available an artificial barrier for Arabian monsoon to showers in the desertic terrain. There will be no harm in implementation of this project. If in any case we will not get success for more rain due to plantation in the desert even then we are assured for wood and fodder of animals as well as it will help to check further extension of the desert. We may select trees out of which we can get fruits, seeds, animal fodder, beverage, medical value, timber, firewood, craft wood, fiber for making paper and cloths, resin/gum/latex, honey etc. It will definitely increase prosperity graphs of villagers residing in the course of the river. Not only the plants will be good for human beings but also they will provide shelter and fodder for wild animals too. In addition to this few ponds may be developed in course of the river for fisheries and aqua culture.

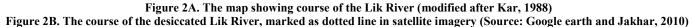


Photo 1. Large diameter pipeline laying work under process from Pokaran to Balotra via Bhaniyana and Phalsund villages









We can plan for remaining other palaeochannels of the desert to link them either with Indira Gandhi Canal or with proposed National River Linking Project of Government of India to recharge groundwater. Water recharging sights of palaeochannels will also be good for tree plantation.

#### **Trees and Rain**

Trees humidify air through evapotranspiration for the great majority of inland rain. Trees got a process called transpiration through which it sends out the excess water in the form of water vapour through small pores present on the leaf surface and this increases content of water vapour in the atmosphere leading to precipitation in form of rain. This phenomena is exhibited by most of the land plants and among plants, trees are by far the most effective evapotranspirers. The planting of trees can surely increase local precipitation.

It is also observed by Spracklen *et al.* (2012) that 'for more than 60 percent of the tropical land surface, air that has passed over extensive vegetation in the preceding few days produces at least twice as much rain as air that has passed over little vegetation'.

#### Conclusion

If palaeochannels are utilized for plantation, groundwater recharge, establishment of artificial ponds for aqua-culture development than it is surely that these will bring prosperity in life of local residents. Even if there is no increase in rain at least plants wills be there to check the further extension of the desert and wood will be available for multiple uses.

### REFERENCES

- Bakliwal, P. C. and Grover, A. K., 1988. Signature and migration of Sarasvati river in Thar desert, western India. *Rec. Geol. Surv. India*, 116 (3–8), 77–86.
- Bhardwaj, O. P., 1987. Vedic Saraswati. J. Indol. Stud., 2, 38– 58.
- Bhadra, B. K., Gupta, A. K. and Sharma, J. R., 2009. Saraswati Nadi in Haryana and its linkage with the Vedic Saraswati River –Integrated study based on satellite images and ground based information. J. Geol. Soc. India, 73, 273–288.
- Ghosh, B., Kar, A. and Hussain, Z., 1979. The lost courses of the Saraswati River in the Great Indian Desert: New evidence from LANDSAT imagery. *Geogr. J. London*, 145 (3), 446–451.
- Gupta, A. K., Sharma, J. R., Sreenivasan, G. and Srivastava, K. S. 2004. New findings on the course of River Sarasvati. J. Indian Soc. Remote Sensing, 32(1), 1024.
- Gupta, A.K., Sreenivasan, G., Sharma J.R. and Srivastava, K.S. 2003. Confirming the presence of palaeochannels in western part of Jaisalmer District, Rajasthan through Integration of space and ground methods. Proc. Indian Natn Sci Acad, 69, A, No.2, 231-239.
- Jakhar S. R., 2010. Desiccated Lik River of the Thar Desert: A Potential Site for Flood Fury, Rajasthan, Western India. Proc. Asian Conf. Remote Sensing, Nov. 01-05, 2010, Hanoi, Vietnam, 6p. www.a-a-r-s.org/acrs/proceeding/ ACRS2010/Papers/ Oral%20Presentation/TS18-5.pdf
- Kar, A. and Ghosh, B., 1984. The Drishadvati river system of India – An assessment and new findings. *Geogr. J.*, 150 (2), 221–229.

- Kar, A., 1988. The Lik River of the Thar Desert: Its source, courses and present condition, (in Tiwari, A.K. ed.), Desertification: Monitoring and Control, pp. 249 – 255.
- Kar, A., 1999. A hitherto unknown palaeodrainage system from the radar imagery of southeastern Thar Desert and its significance. In *Vedic Saraswati: Evolutionary History of a Lost River in Northwest India* (eds Radhakrishna, B. P. and Merh, S. S.), Geological Society of India, Bangalore, vol. 42, pp. 229–235.
- Kochhar, R., 1997. The Vedic People their History and Geography. *Orient Longman*, Hyderabad, 259p.
- Rajawat, A. S., Sastry, C. V. S. and Narain, A. 1999. Application of pyramidal processing on high resolution IRS I-C data for tracing migration of the Saraswati River in parts of Thar Desert. In *Vedic Saraswati: Evolutionary History of a Lost River in Northwest India* (eds Radhakrishna, B. P. and Merh, S. S.), Geological Society of India, Bangalore, vol. 42, pp. 259–272.
- Roy A. B. and Jakhar S. R. 2001. Late Quaternary drainage disorganisation, and migration and extinction of the Vedik Saraswati. Current Science, 81(9), pp. 1188-1195.
- Roy A. B. and Jakhar S.R., 2002. Geology of Rajasthan (Northwest India) Precambrian to Recent. Scientific Publishers (India), Jodhpur. 421p.
- Sahai, B. 1999. Unraveling the 'lost' Vedic Sarasvati. In Vedic Saraswati: Evolutionary History of a Lost River in Northwest India (eds Radhakrishna, B. P. and Merh, S. S.), Geological Society of India, Bangalore, vol. 42, pp. 121– 142.
- Spracklen, D. V. Arnold S. R. and Taylor C. M. 2012. Observations of increased tropical rainfall preceded by air passage over forests. Nature 489, 282–285, nature doi: 10.1038/Nature11390.
- Valdiya, K. S., 2002. Saraswati: The River that Disappeared, Universities Press (India) Ltd, Hyderabad, 116p.
- Yashpal, Sahai, B., Sood, R. K. and Agarwal, D. P., 1980. Remote sensing of the 'lost' Saraswati River. Proc. Indian Acad. Sci., Earth Planet. Sci., 69, 317–331.

\*\*\*\*\*\*